

STA+ Extension

Luca Giovannini



STA+ overview



STAplus 1.0 Standard specifies a backwards compatible extension to the OGC SensorThings API Part 1: Sensing Version 1.1 (STA) Standard data model.

STAplus extension is based on requirements from the Citizen Science community.

- The dominant use for the OGC SensorThings API (STA) data model (and API) can be coined with the use case "single authority provides sensor readings to consumers".
- The **STAplus extension INSTEAD**:
 - Is designed to support a model in which **observations are owned by different users** that may express the **license** for re-use.
 - The extension supports expressing explicit **relations between observations** and creating **groups of observations** to containerize observations that belong together.
 - **Relations** can be created among any individual observations or observations of a group to support performant Linked Data extraction and semantic queries.

OGC® DOCUMENT: 22-022

External identifier of this OGC® document: http://www.opengis.net/doc/{doc-type}/ {standard}/{m.n}



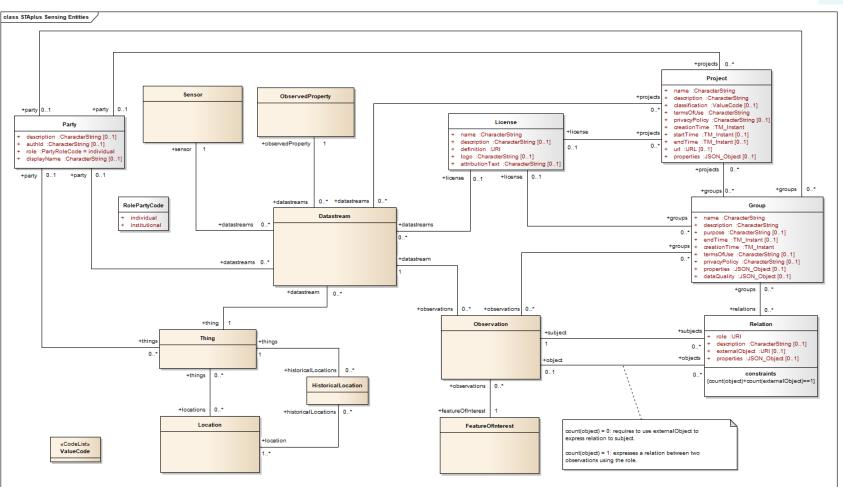
https://portal.ogc.org/files/103639

OGC SENSORTHINGS API 1.1 EXTENSION: STAPLUS 1.0



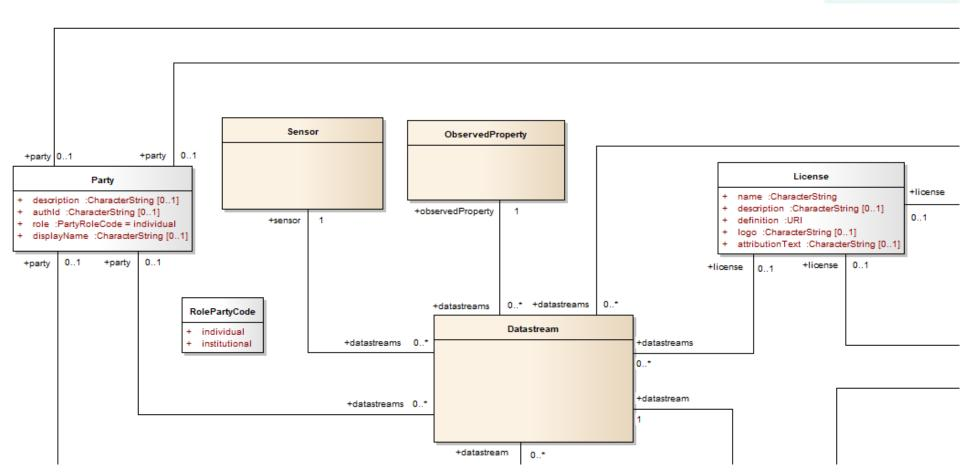
STA+ schema





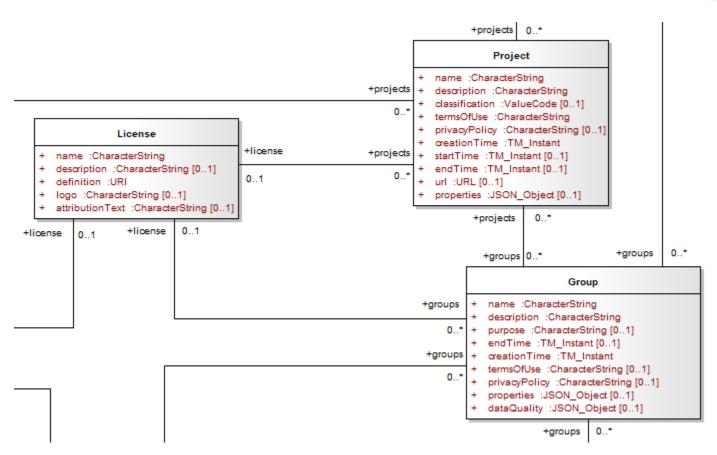
STA+ schema – detail 1 of 3





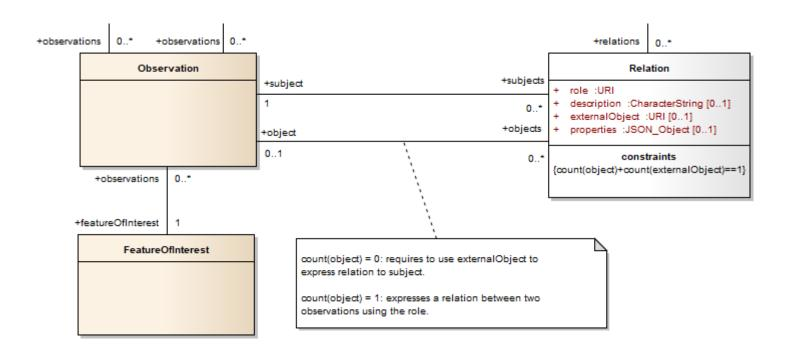
STA+ schema – detail 2 of 3





STA+ schema – detail 3 of 3





STA+ implementation...



